

India Meteorological Department (Ministry of Earth Sciences)

BULLETIN NUMBER: 17 (BOB/07/2021)

TIME OF ISSUE: 0850 HOURS IST

DATED: 05.12.2021

FROM: INDIA METEOROLOGICAL DEPARTMENT (FAX NO. 24643965/24699216/24623220)

TO: CONTROL ROOM, NDM, MINISTRY OF HOME AFFAIRS (FAX.NO. 23093750) CONTROL ROOM NDMA (FAX.NO. 26701729) CABINET SECRETARIAT (FAX.NO.23012284, 23018638) PS TO HON'BLE MINISTER FOR S & T AND EARTH SCIENCES (FAX NO.23316745) SECRETARY, MOES, (FAX NO. 24629777) H.Q. (INTEGRATED DEFENCE STAFF AND CDS) (FAX NO. 23005137/23005147) **DIRECTOR GENERAL, DOORDARSHAN (23385843)** DIRECTOR GENERAL, AIR (23421105, 23421219) PIB MOES (FAX NO. 23389042) UNI (FAX NO. 23355841) D.G. NATIONAL DISASTER RESPONSE FORCE (NDRF) (FAX NO. 26105912, 2436 3260) DIRECTOR, PUNCTUALITY, INDIAN RAILWAYS (FAX NO. 23388503) CHIEF SECRETARY, ANDAMAN & NICOBAR ISLANDS (FAX NO. 03192-232656) CHIEF SECRETARY, ANDHRA PRADESH (FAX NO. 0863-2441029, 08645-246600) CHIEF SECRETARY, GOVT. OF ODISHA (FAX NO. 0674 -2536660) CHIEF SECRETARY, GOVT. OF WEST BENGAL (FAX NO. 033-22144328) CHIEF SECRETARY, TAMIL NADU (FAX NO 044-25672304) CHIEF SECRETARY, PUDUCHERRY (FAX NO 0413-2334145) CHIEF SECRETARY, ASSAM (FAX NO. 0361-2260900) CHIEF SECRETARY, MEGHALAYA (FAX NO 0364-2225978) CHIEF SECRETARY, MIZORAM (FAX NO 0389-2322745) CHIEF SECRETARY, TRIPURA (FAX NO 0381-2414013)

Sub: Deep Depression remnant of Cyclonic Storm 'JAWAD' over northwest and adjoining westcentral Bay of Bengal

The **Deep Depression remnant of Cyclonic Storm 'JAWAD'** (Pronounced as JOWAD) over westcentral Bay of Bengal moved north-northeastwards with a speed of 15 kmph during past 06 hours, and lay centered at 0530 hrs IST of today, the 05th December 2021, over northwest and adjoining westcentral Bay of Bengal near Lat. 18.2°N and Long. 85.4°E, about 230 km east-northeast of Vishakhapatnam (Andhra Pradesh), 130 km south-southeast of Gopalpur (Odisha), 180 km south-southwest of Puri (Odisha) and 270 km south-southwest of Paradip (Odisha).

It is likely **to** move north-northeast wards, **weaken further into a Depression** and reach Odisha coast near Puri around noon of today, the 5th December. Subsequently, it is likely to continue to move north-northeastwards along Odisha coast towards West Bengal coast and weaken into a well marked low pressure area during subsequent 12 hours.

Date/Time(IST)	Position (Lat. ⁰ N/ long. ⁰ E)	Maximum sustained surface wind speed (Kmph)	Category of cyclonic disturbance
05.12.21/0530	18.2/85.4	50-60 gusting to 70	Deep Depression
05.12.21/1130	19.1/85.9	45-55 gusting to 65	Depression
05.12.21/1730	19.8/86.4	40-50 gusting to 60	Depression
05.12.21/2330	20.6/87.3	30-40 gusting to 50	Low Pressure Area

Forecast track and intensity are given in the following table:

<u>Warnings:</u>

(i) Rainfall (warning graphics enclosed)

5th Dec.: Light to moderate rainfall at many places with heavy to very heavy rainfall at isolated places likely over Odisha & Gangetic West Bengal and heavy rainfall at isolated places over south Assam & Meghalaya, Mizoram and Tripura.

6th Dec.: Light to moderate rainfall at many places with **heavy rainfall at isolated places** likely over Assam & Meghalaya, Mizoram and Tripura.

(ii) Wind warning

- Squally wind speed reaching 50-60 kmph gusting to 70 kmph prevails over northwest and adjoining westcentral Bay of Bengal. It would gradually decrease becoming 40-50 kmph gusting to 60 kmph over northwest and adjoining westcentral Bay of Bengal by evening of today, the 5th December. It would decrease further becoming 30-40 gusting to 50 kmph over northwest Bay of Bengal by night of today, the 5th December.
- Squally winds speed reaching 45-55 kmph gusting to 65 kmph likely to prevail along & off North Andhra Pradesh coast during next 06 hours and along & off Odisha coast till evening of today.
- Squally wind speed reaching 35-45 kmph gusting to 55 kmph also likely to commence along & off West Bengal coast till evening of today, the 5th December.

(iii) Sea condition

 Rough to very rough Sea conditions likely to prevail over northwest & adjoining westcentral Bay of Bengal and along & off North Andhra Pradesh – Odisha & West Bengal coasts during next 24 hours.

(iv) Fishermen Warning (warning graphics enclosed)

Fishermen are advised not to venture into northwest & adjoining westcentral Bay of Bengal, along & off Odisha-West Bengal coasts during next 24 hours and along and off north Andhra Pradesh during next 12 hours.

(v) Advisory to along & off shore Installations

The off-shore & alongshore operations along north Andhra Pradesh, Odisha & West Bengal coasts are advised to be to be regulated till evening of today, the 05th December 2021.

(vi) EXPECTED IMPACT & ACTION SUGGESTED (For Gajapati, Ganjam, Puri, Khurda, Cuttack, Jagatsinghpur & Kendrapara districts of Odisha) during next 12 hours.

A. Impact Expected

- Breaking of tree branches.
- > Localized Flooding, water logging and inundation in low lying areas due to Heavy rain.
- > Disruption of traffic in roads of major cities due to water logging leading to delayed travel.
- Minor damage to kutcha roads.
- Damage to horticulture and standing crops in some areas due to inundation. Damage to banana, Papaya & Moring (Drumstick) trees due to strong winds.

B. Action Suggested

- Fishermen are advised not to venture into northwest & adjoining westcentral Bay of Bengal, along & off Odisha-West Bengal coasts during next 24 hours and along and off north Andhra Pradesh during next 12 hours.
- Check for traffic congestion on your route due to heavy rain before leaving for your destination.
- > Follow any traffic advisories that are issued in this regard.
- > Avoid going to areas that face the water logging problems often.
- ➤ Stay in safe places.

Next Bulletin will be issued at 1130 hrs IST of today, the 05th December 2021.

(Ananda Kumar Das) Scientist-E, RSMC, New Delhi

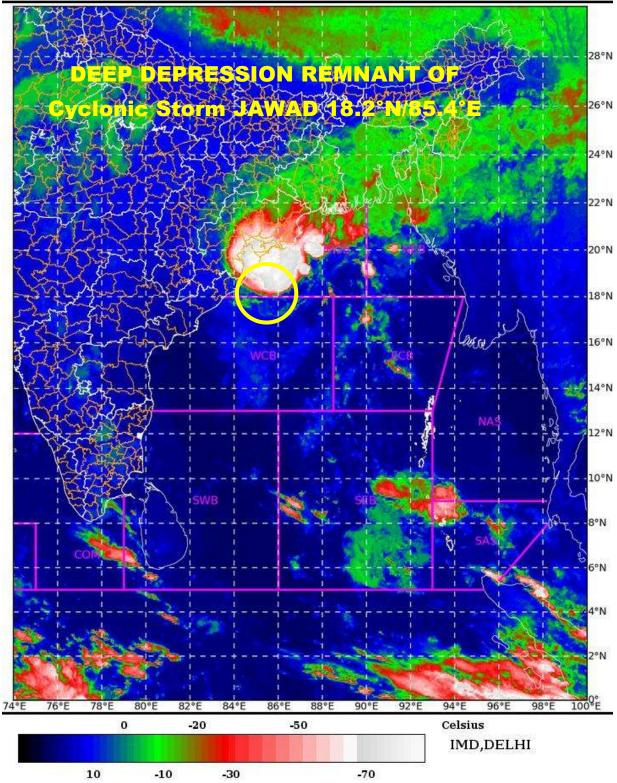
Copy to: ACWC Kolkata/ CWC Vishakhapatnam/CWC Bhubaneswar/RMC Guwahati

LEGEND: Heavy Rainfall: 64.5 to 115.5mm, Very Heavy Rainfall: 115.6 to 204.4mm Most Places: more than 76% of total stations, Isolated Places: Less than 25% of total stations

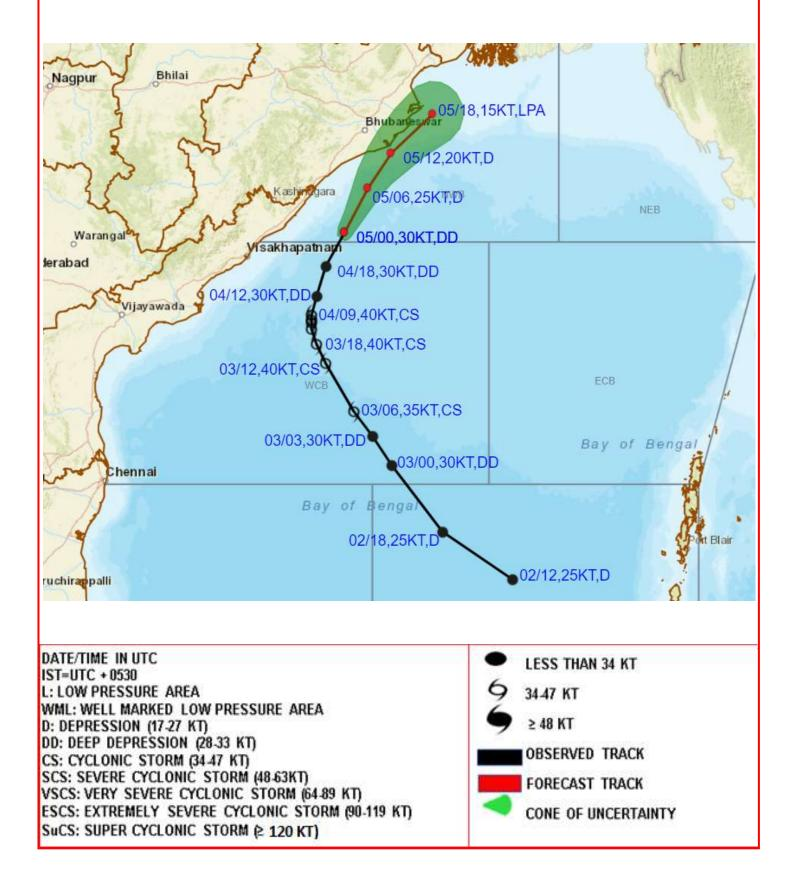
SAT : INSAT-3D IMG IMG_TIR1_TEMP 10.8 um 05-12-2021/(0100 to 0126) GMT 05-12-2021/(0630 to 0656) IST



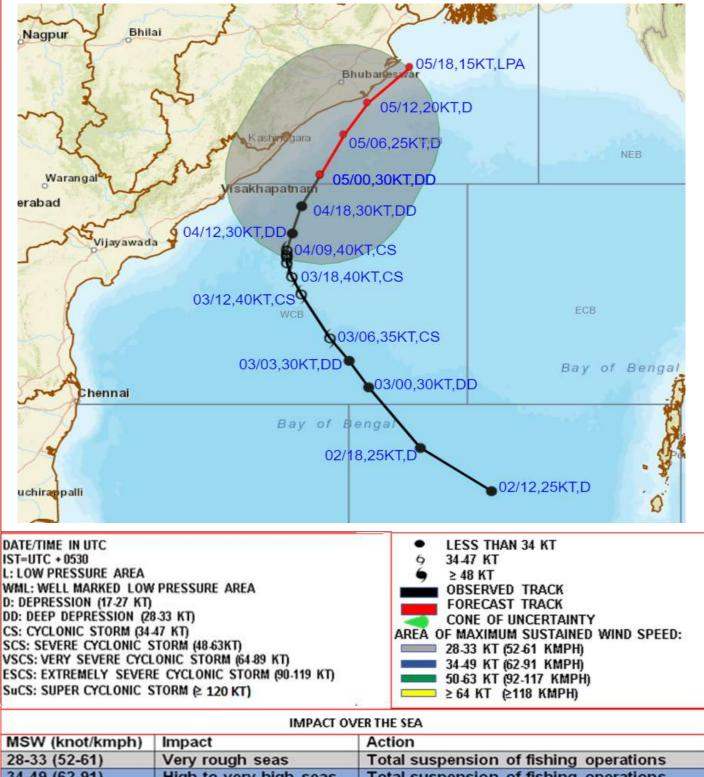
L1C Mercator



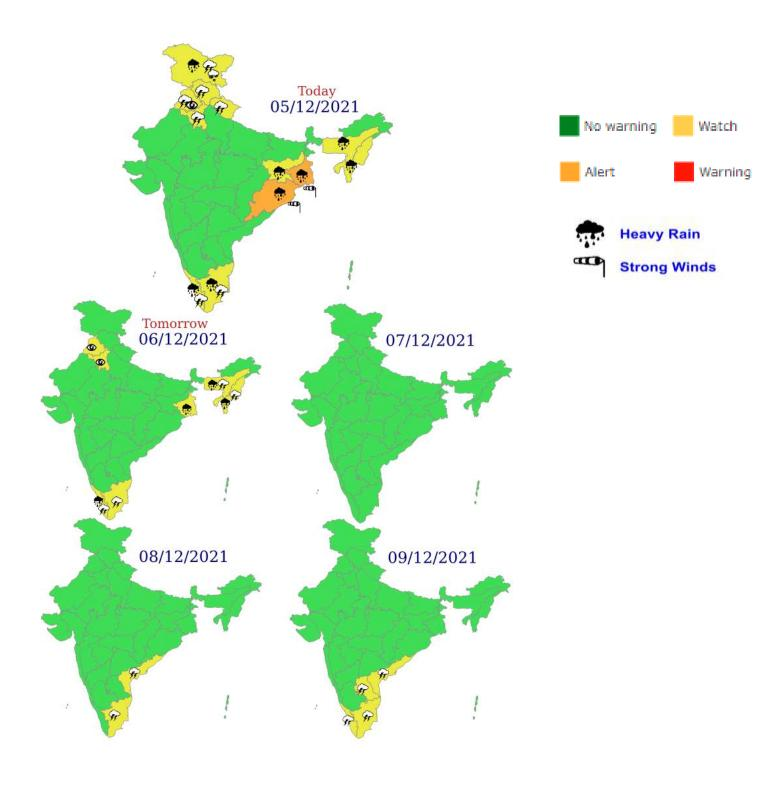
OBSERVED AND FORECAST TRACK ALONGWITH CONE OF UNCERTAINTY OF DEEP DEPRESSION (REMANANT OF CYCLONIC STORM 'JAWAD') OVER NORTHWEST ADJOINING WESTCENTRAL BAY OF BENGAL BASED ON 0000 UTC OF 5th DECEMBER, 2021



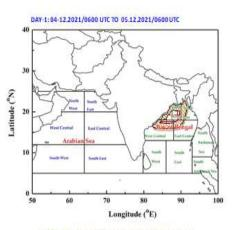
OBSERVED AND FORECAST TRACK ALONGWITH QUADRANT WIND DISTRIBUTION OF DEEP DEPRESSION (REMANANT OF CYCLONIC STORM 'JAWAD') OVER NORTHWEST ADJOINING WESTCENTRAL BAY OF BENGAL BASED ON 0000 UTC OF 5th DECEMBER, 2021



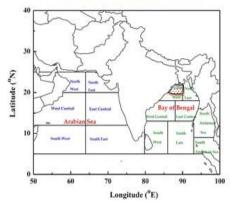
20-33 (32-01)	very rough seas	Total suspension of listing operations
34-49 (62-91)	High to very high seas	Total suspension of fishing operations
50-63 (92-117)	Very high seas	Total suspension of fishing operations
≥ 64 (≥118)	Phenomenal	Total suspension of fishing operations



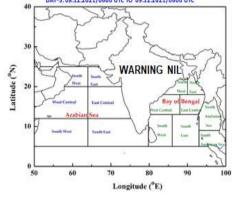
INDIA METEOROLOGICAL DEPARTMENT FISHERMAN WARNING FOR BAY OF BENGAL AND ARABIAN SEA



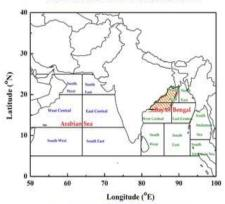




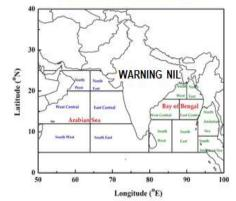




DAY-2: 05.12.2021/0600 UTC TO 06.12.2021 /0600 UTC







AREA UNDER FISHERMEN WARNING

